
## **DISCOVER OMAN AND ITS GEOLOGY**

A tour to discover northern Oman with a special focus on goelogy. By visiting the lowhills, the high mountains, osasis, desert, and wadis, we'll get to understand the geological background of omani mountains and its famous ophiolites.



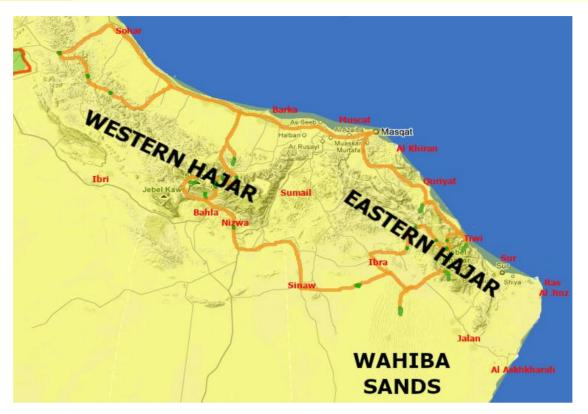
#### Level 2 Quite easy tours with easy hikes (no more than 4 hours walking and 300m height difference). These tours might include swimming but no aquatic hike nor canyoning. There is always the option, for the participants who wish it, not to do the walk ; when possible, an alternative program can be offered to them ; otherwise, they will wait in a beautiful spot.

Length	10 Day
Doable in	JANUARY - FEBRUARY - MARCH - NOVEMBER - DECEMBER
444	3 Nights in accomodations (hotel, guesthouse, lodge, etc)
谷谷谷	6 Nights wild camping (with tents, thick mattrass, mats, dishes, cooking dear), comfortable (but with no toilets) with the assistance of vehicules. Usualy tarticipants pitch their tent by themselves while we set up the collective camp

Start	Muttrah		
Ends	Muttrah		
LIUS	Wattran		
GUESTS			PRICE PER PERSON
2	930 OMR	2434 USD	
3	730 OMR	1910 USD	
4	650 OMR	1701 USD	
5	720 OMR	1884 USD	
6	650 OMR	1701 USD	
7	600 OMR	1570 USD	
8	580 OMR	1518 USD	



Lowhills - Wadi Bani Kharus - Wadi Bani Awf - Al Hamra - Misfat Al Abreyeen - Jebel Shams -Nizwa - Birkat Al Mouz - Sinaw - Wadi Bani Khalid - Wahiba Desert - Eastern Hajar's Plateau -Wadi Shab - Wadi Tiwi - Wadi Al Arbeyeen



Nota sobre la We have vehicules ; so luggages are always transported by car. You only have to carry daypack while hiking.

# DAY 1

#### 🚍 Transfer to Wadi Jizzi (3 hours 30 - 300 Km)

#### Pilow Lava wall (2 hours ) 4

P Lowhills

We stop to see the famous wall of pilow lava that made the cover of Geotimes magazine. Speech about the formation of the oceanic floor. Not far from here, we'll also see some dykes and some radiolarites.

#### Various stops of geological interest near Wadi Jizzi (2 hours )

We stop to see copper menarlization near the Majan copper mines, basalt columns, rodiolarites, sheeted dykes, and a black smoker.

🚍 Transfer to Wadi Al Haylayn (2 hours 30 - 180 Km)

#### Layered gabbros in Wadi Al Haylayn (1 hour ) $\checkmark$

From the village of AI Haylayn we enter the wadi. After crossing nice palm gardens, we quickly find some very beautiful layered gabbros. Speech about the composition of the rocks forming the oceanic crust

# 旕旕旕 Camping in the foothills

Wild place, surrounded by rocky hills Individual camping tent





Breakfast - Lunch - Dinner

DAY 2	Transfer to a foothill wadi (2 hours - 90 Km)
₽ Lowhills	<ul> <li>Short walk in the deset near Al Abyadh (1 hour )</li> <li>We stop for a short walk in this small desert. Here the sands cover rocky hills.</li> <li>Walking time : 1 to 2 hours</li> </ul>
₽ Lowhills	Geologic excursion in Wadi Al Abyadh (3 hours 30) We first stop in front of the Moho : the limit between the oceanic crust and the mantle is particularly visible here. That's what Wadi Al Abiyadh is famous among geologists for. Speech about the Moho. We then walk up the wadi ; this walk is like a trip to the center of the earth : after the rocks of the oceanic crust, we discover rocks from the mantel Sometimes, there is a wonderful pool where we can swim in.

# 浴浴浴 Camping in a wadi of the foothills

Individual camping tent





## DAY 3 Transfer to Wadi Bani Kharus (1 hour 15 - 55 Km) Geological excursion in Wadi Bani Kharus (1 hour 30) We first stop at the entrance of the Wadi. From there the structure of Oman's mountain chain is well observable : ophiolte, foreign-born sediments, and autoctone sediments. Speech about the strctural formation of the Jebel Akhdhar. 🔁 Wadi Bani Kharus Inside Wadi Bani Kharus, we stop to see rudists and a wonderful angular discordance. Speech about the geological layers forming the autoctone sediments. Transfer to Balad Sit (2 hours - 50 Km) Short walk in the mountain oasis of Balad Sit (2 hours ) We start from the main valley and head to a narrow gorge. This part of the walk is just wonderfull! At the end of the 🔁 Wadi Bani Awf gorge, we discover the village. Built in a small hill and surrounded by cliffs, this village is one of the most beautiful of Oman. We walk through the village and the ardens and come back through an other branch of the small gorge. - Level 1\* - Walking time : 1 to 2 hours - Height differrence : +50m/-50m Mountain guesthouse බබබ

Simple but pleasant guesthouse in a wonderful spot Standard Room breakfast & dinner at the accomodation




DAY 4			Breakfast - Lunch - Dinner
DAT 4		Ð	Transfer to Sharaf Al Alamain (1 hour - 15 Km)
			This drive off-road let us climb some 1000 meters in less than 10 km. It provides us with stunning views over the valley.
	~	Stop at SI	naraf Al Alamain Pass (0 hour 45)
🔁 Wadi Bani Awf			e we have stunning views on both mountainsides. It is ore easy to understand the forming process of the of Oman. Speech about the structure of omani moutains.
		Ð	Transfer to Al Hamra (0 hour 45 - 30 Km)
	~	Visit of a	lively museum of traditional know-hows (1 hour 30)
₽ Al Hamra			afah is a traditional omani house located in the old city of Al Hamra. The women of the vllage welcome us in and show us how they make omani bread, omani coffee, carpets, and different creams and lotions made from plants.
		Ð	Transfer to Misfat Al Abreyeen (0 hour 12 - 10 Km)
	•	Short wal	k in the mountain oasis of Misfat Al Abreyeen (2 hours )
₽ Misfat Al Abreyee		all around	e of the most beautiful mountain village of Oman. It is located on the slope of a canyon. The gardens were built the old village on man-made terraces. Laying at an height of 800 meters, we find their a wide variety of tropical anas, papayas, oranges, limes, dates, pomogranates, etc - Level 1* - Walking time : 1 to 2 hours

- Height differrence : +100m/-100m

Fransfer to Jebel Shams plateau (1 hour 20 - 50 Km)

# 裕裕格 Camping in Jebel Shams Range 1800m high

Individual camping tent



#### Breakfast - Lunch - Dinner

# DAY 5

д Transfer to Al Khitaym (Jebel Shams) (0 hour 20 - 10 Km)

#### ✓ Geological Walk Along Arabia's Grand Canyon (4 hours)

🔁 Jebel Shams

We start from a small hamlet ans walk on an easy path along Arabia's Grand Canyon to reach a troglodyt village which was abandoned in the 80's. We are on the autochton limestone. At several places we cross fossil-rich layers. Of course, we take the time to look for them! You might find here bivalves, gastropods, lovely ursins, and the not so impressive but very interesting orbitolins.

- Level 2\*

- Walking time : 2 to 3 hours

- Height differrence : +250m/-250m

### 🔊 🔊 🔊 Beautifull hotel with simple comfort

A beautiful hotel located in an old quarter of Nizwa, just behind the souk. It's a complex of several old houses which have been renovated with a lot of taste.

Standard Room

breakfast at the accomodation



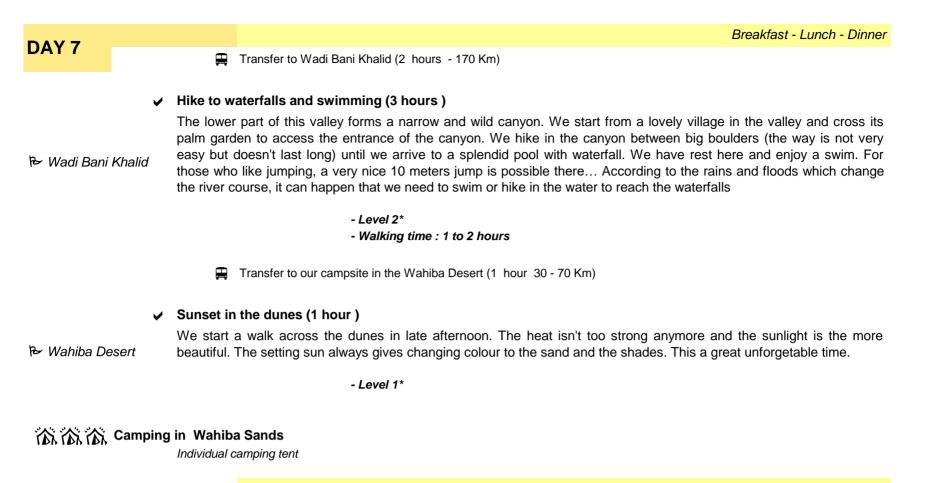
## Breakfast - Lunch - Dinner

DAVE		Breaklast - Lunch - Dinner
DAY 6	✓	Visit of the fort of Nizwa (1 hour )
₽ Nizwa		The fort of Nizwa was rehabilitated recently. He has a defensive part (the so called citadelle) and a housing part (which was designed or the Imam and the scholars). From the top of the citadelle e have stunning views over nizwa and its palm cove, the largest of the country. The underfloor of the fort was occupied by prison cells. These have been equiped to receive a museum about local culture. The museum is small but very well done. It is worth a visit!
	✓	Souq of Nizwa (1 hour 30)
₽ Nizwa		Nizwa is a major city of Oman located at the foot of the mointains in the interior. In the past it was the capital of the country and remains the cultural center of the country for mountain people. The Souq was rehabilitated some 15 years ago. Friday is the market day, called 'Souq Al Jumaa', and brings visitors from the nearby mountains as well as bedous from the desert side. The livestock souq is particularly worth a visit. But you find also the fish souq, vegetable souq, meat souq, as well as some people saling moutain honey, dates, incense, and anything you might need.
		Transfer to Birkat al Mouz (0 hour 30 - 25 Km)
	✓	Stop above Birkat Al Mauz (1 hour )
₽ Birkat Al Mot	uz	On the road, we stop to have a look at very colourful walls of Hawasina sediments. We then head to a point of view over Birkat Al Mauz. The huge palm grove and old villages are lovely. It is also a good place to see Hawasina scales on autoctone limestone.
		Transfer to our campsite in a rocky desert (2 hours 30 - 170 Km)
	~	Short walk in hawasina hills (1 hour )
₽ Sinaw		We have a small walk in these siliceous hills. Speech about hawasina sediments.

# **渝 渝 屳 Camping in a rocky desert**


It's an environment typical of Oman : geologists call these rocks the "Hawasina Complex" Individual camping tent







	Dicariast - Lanon - Dimer
DAY 8	Transfer to an oasis of the Estarn Hajar (6 hours - 200 Km)
	✓ Geological stops across the Eastern Hajar (0 hour)
₽ Eastern Hajar's Plateau	This a crossing rich in geological interest. First, at the feet of the plateau, we'll find pillow-lavas and indigenoussediments covered by transgressive limestone. Then, climbing up the plateau we'll have intersting views that will help us understand how the omani mountain range was formed and then covered in its eastern part by more recent limestone that we call 'transgressive'. On the plateau, we'll stop to look for fossils, above all numulites. As we'll go down to the seaside we'll see the numerous terraces pointing out the steps of the second surrection of the mountain range.
	✓ Walk to a mountain oasis (3 hours)
☞ Eastern Hajar's Plateau	From the end of the dirt track, we walk down on a good path to a village, located in a very scenic place : down impressive cliffs, at the entrance of a wonderfull canyon. The place is remote and really beautiful. We can also swim in one of the first pools of the canyon. <i>Level 1</i> *
	- Walking time : 1 to 2 hours
	- Height differrence : +100m/-100m



DAY 9		Breakfast - Lunch - Dinner
DATS		🚍 Transfer to a mountain oasis of the Eastern Hajar (2 hours - 70 Km)
	$\checkmark$	Walk in a mountain oasis (3 hours )
æ Eastern Hajar's Plateau		We discover this remote and secluded (the access dirt track was built only in 2013!) village set in a spectacular location. It's a lush green oasis in the middle of on arid mountain! - Level 2*
		- Walking time : 1 to 2 hours
		- Height differrence : +100m/-100m
		🚍 Transfer to Tiwi (1 hour 30 - 35 Km)
		A great dirty track to go down from the plateau, with stunning views over the sea!
	~	Walk and swim in Wadi Shab (3 hours )
₽ Wadi Shab		We start from the sea and start hiking in the wadi. After 45 minutes or 1 hour walk in this beautiful wadi we'll go to the water : we swim from pool to pool to reach a waterfall flowing in a cave. We come back the same way. The valley, the walk, and the swim are very beautiful, but the place iis now very touristic and often crowded. - Level 1*
		- Walking time : 1 to 2 hours

## 🕫 🧔 🧔 Hotel facing the sea

A nice small hotel very well located, just before the village of Tiwi, in front of the sea, and at the entrance of Wadi Tiwi. The hotel has a swimming pool and a garden.

Standard Room

Modern and comfortable room with private bathroom. breakfast at the accomodation














	Breakfast - Lunch -
DAY 10	🚍 Transfer to Wadi Tiwi (0 hour 45 - 25 Km)
v	Short walk and simming in Wadi Tiwi (2 hours ) A wonderfull valley, with a river and water pools, a huge palm grove streching along it on terraces, villages, and scenic
₽ Wadi Tiwi	mountain slopes. We drive through the valley and have a short walk to go for a swim. - Level 2*
	- Walking time : 1 to 2 hours - Height differrence : +50m/-50m
v	Observation of serpentine outcrops (3 hours )
₽ Wadi Tiwi	On the way we'll see several outcrops of ophiolites and in some places very beautififul serpentine Walking time : 1 to 2 hours
	- Height differrence : +50m/-50m
	Transfer to Wadi Al Arbeyeen (2 hours - 105 Km)
	Swimming in Wadi Al Arbeyeen (1 hour 30)
₽ Wadi Al Arbeyeen	A the end of the track we discover a wonderful pool and a waterfall. They are located at the foot of the last village of the valley. The surroundings are fabulous and swimming there is very pleasant. For those who like jumping in the water, a 5 meters jump is possible there.
♥ ₩adi Al Arbeyeen	<b>Observation of indigenous and transgressive sediments (1 hour )</b> This wadi offers us very clear examples of the transgressive limestone that covers already folded indigenous sediments.

Transfer to Muttrah (2 hours 15 - 160 Km)



	1	Difficulty level Hiking & Easy Walking
Level 1		No difficulty. Easy and short walks. Apporpriate for anyone walking occasionaly
Level 2		Easy hikes with elevation gain of less than 300 meters with no big terrain difficulty
Level 3		Hikes with an elevation gain from 300 to 800 meters. Appropriate for those who are used to walk in the mountain. The hikes mentioned Level 3 with a lesser elevation gain present terrain difficulties
Level 4		Hikes with an elevation gain from 800 to 1100 meters. For fit mountain hikers
Level 5		Long hikes with an elevation gain of more than 1000 meters and may require scrambling or easy climbing in some parts of the trail